



## Enhancing Community Based Early Warning Systems in Nepal with Flood Forecasting Using Local and Global Models

**Sumit Dugar (1**), Paul Smith (2,3), Binod Parajuli (4), Sonu Khanal (5), Sarah Brown (6), Dilip Gautam (1), Dinanath Bhandari (7), Gehendra Gurung (7), Puja Shakya (1), RamGopal Kharbuja (4), and Madhab Uprety (1)

(1) Practical Action Consulting South Asia, (2) Waternumbers, Lancaster, UK, (3) ECMWF, Reading, UK, (4) Nepal Department of Hydrology and Meteorology (DHM), (5) FutureWater, Netherlands, (6) Practical Action Consulting UK, (7) Practical Action Nepal





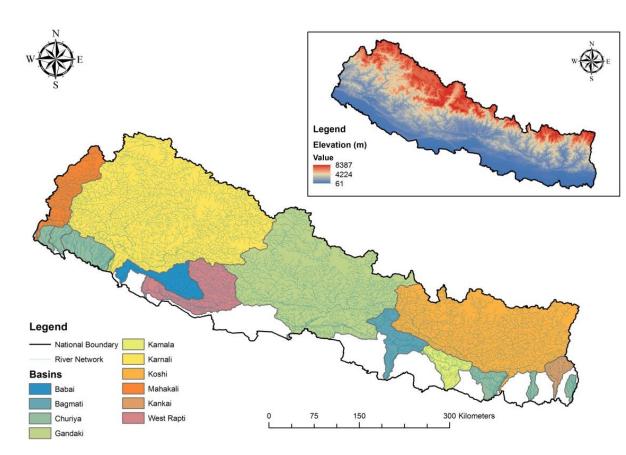
Department of Hydrology and Meteorology Government of Nepal



# **Community Based Flood EWS in Nepal**

#### Background

- Operationalizing effective Flood Early Warning Systems (EWS) in developing countries like Nepal poses numerous challenges
- Despite these challenges, simple real-time monitoring based Flood EWSs have been in place for the past decade
- Piloted in major river basins of Nepal by Practical Action and Nepal Department of Hydrology and Meteorology (DHM)

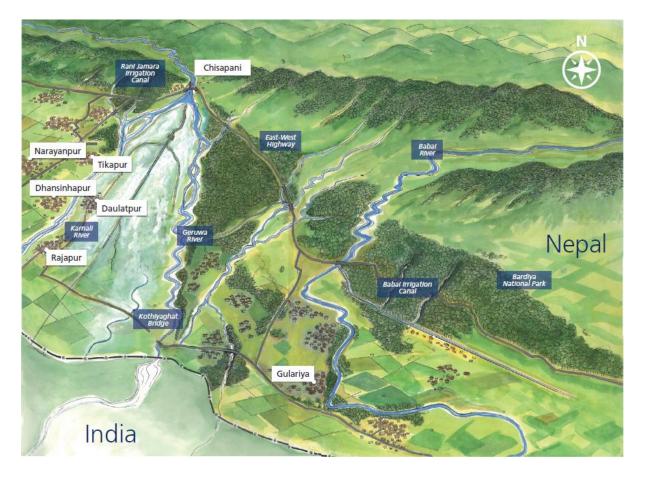


Major River Basins of Nepal. Source: Practical Action (2016)

# **Community Based Flood EWS in Nepal**

#### **Challenges and Constraints**

- Complex topography and geology, sparse network of river and rainfall gauging stations and diverse socio-economic conditions
- Key constraint of these simple early warning systems is the limited lead time for response as little as 2-3 hours, especially for rivers originating from steep mountainous catchments



Schematic of Karnali Basin, West Nepal. Source: Zurich (2015)

# **Components of Community Based Flood EWS**

### Nepal Experience

- Risk Knowledge
- Monitoring and Warning Service
- Response Capabilities
- Dissemination and Communication

Mobile phones and web services are key to exchange and disseminate information on EWS in Nepal

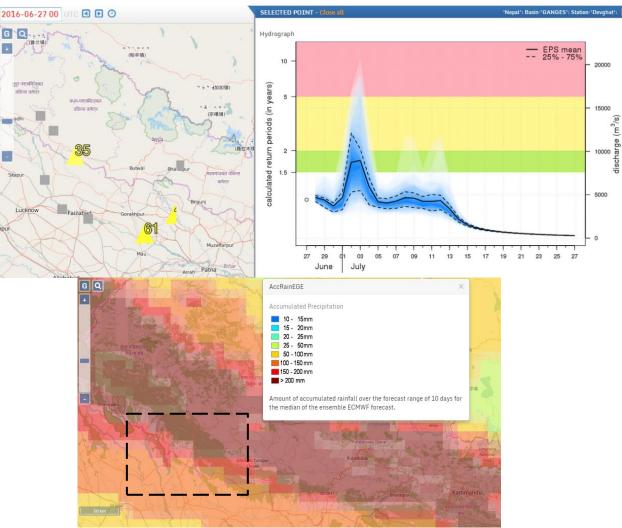


Elements of Community Based EWS. Source: Practical Action (2008)

## **Global Models**

#### Global Flood Awareness System (GLoFAS)

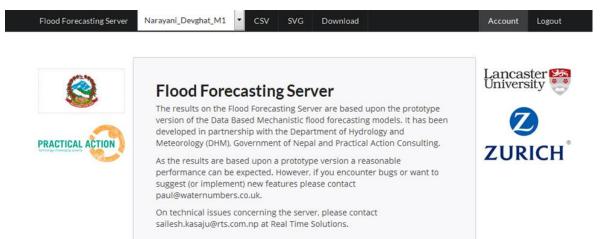
- Streamflow prediction having a temporal resolution of 14 days for major reporting points of Nepal
- Based upon distributed hydrological simulations using numerical ensemble weather forecasts from the ECMWF (European Centre for Medium-Range Weather Forecasts)
- Provides 10 day accumulated rainfall and probability (%) of exceeding 50, 150 and 300 mm of accumulated rainfall over forecast range of 10 days for the ensemble ECMWF forecasts

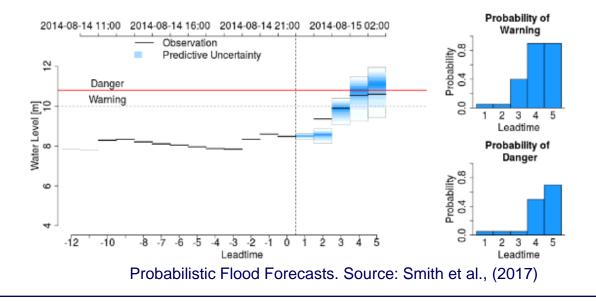


## **Local Models**

#### **Operational Probabilistic Flood Forecasting Model**

- Low data approach to forecast water levels, developed jointly through a research/practitioner partnership with Lancaster University, WaterNumbers (UK) and the International NGO Practical Action
- Data-Based Mechanistic Modelling (DBM) techniques, the model assimilates rainfall and water levels to generate localized hourly flood predictions, which are presented as probabilistic forecasts, increasing lead times from 2-3 hours to 7-8 hours

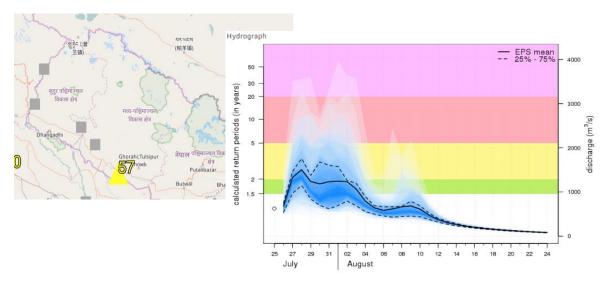


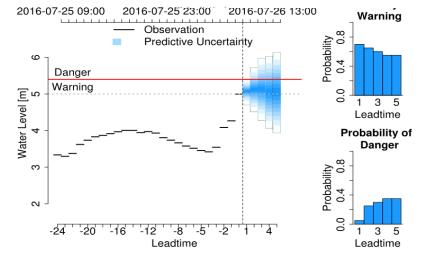


## Monsoon 2016 Nepal

#### Global and Local Models Operationalized in West Rapti Basin

- On 25 July 2016, GLoFAS hydrological forecasts for the West Rapti indicated a sharp rise in river discharge above 1500 m3/sec (equivalent to the river warning level at 5 meters) with 57% probability of exceeding the Medium Level Alert in two days
- Rainfall stations upstream of the West Rapti catchment recorded heavy rainfall on 26 July, and localized forecasts from the probabilistic model at 8 am suggested that the water level would cross a predetermined warning level in the next 3 hours



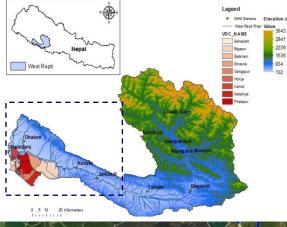


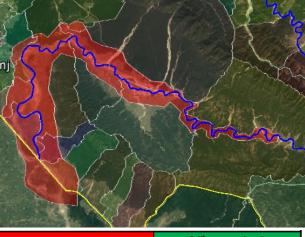
## **Research Into Use**

West Rapti Basin

- Flood Forecasting Section at DHM issued a flood advisory, and disseminated SMS flood alerts to more than 13,000 at-risk people residing along the floodplains. Water levels crossed the danger threshold (5.4 meters) at 11 am, peaking at 8.15 meters at 10 pm on 26 July
- Extension of the warning lead time from probabilistic forecasts was significant in minimizing the risk to lives and livelihoods as communities gained extra time to prepare, evacuate and respond







Rising water level: near warning level	above warning level	above danger level	falling water level: below warning
Westrapti Kusumko jalamapan	jalamapan kendrama	Westrapti Kusumko jalamapan	Westrapti Kusumko jalamapan
kendrama jalsataha chetawani taha	jalsataha le chetawani taha	kendrama jalsataha le khatara ko	kendrama jalsataha samanya
najik pugekole sajag rahanuhuna	par garekole sajag	taha par garekole surakchhit sthan	awasthama farkiyekole tatkal
anurodh chha	rahanuhuna anurodh chha	ma rahanuhuna anurodh chha	kunai khatara chhaina

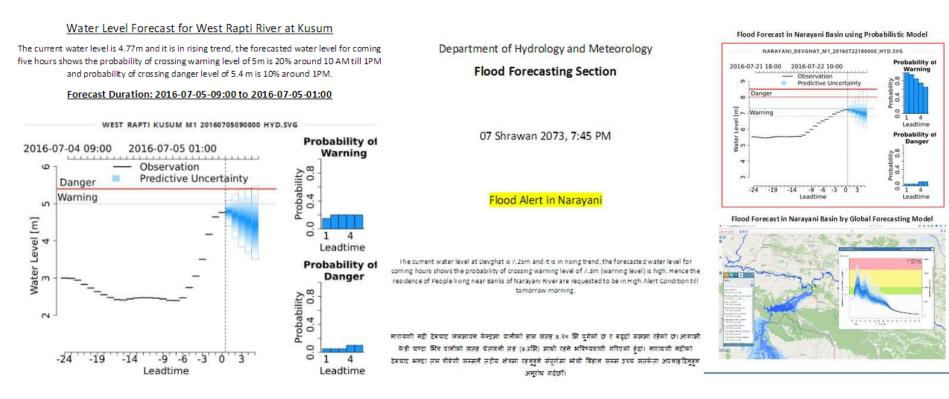
Total Number of Message Sent: 13205 Total Number of Successful Message: 9064 Total Number of Failed Message: 4141

Mobile SMS Interface. Source: Nepal Department of Hydrology and Meteorology (2016)

## **Science Policy Interface**

DHM utilized forecasts from Local and Global Models enabling them to produce flood advisories and make decisions on sending mobile SMS to vulnerable communities residing along the Narayani and West Rapti river basins during the 2016 Monsoon

Department of Hydrology and Meteorology Flood Forecasting Section



Flood Advisories for Nepal. Source: Nepal Department of Hydrology and Meteorology (2016)

## Challenges and Uncertainties Way Forward

- Forecasting tools have contributed to enhance the effectiveness and efficiency of existing community based systems, increasing the lead time for response
- Extensive research is required on appropriate ways to interpret and disseminate probabilistic forecasts having longer (2-14 days) and shorter (3-5 hours) time horizon for operational deployment as there are numerous uncertainties associated with predictions

Nat. Hazards Earth Syst. Sci., 17, 423–437, 2017 www.nat-hazards-earth-syst-sci.net/17/423/2017/ doi:10.5194/nhcss-17-423-2017 @ Author(s) 2017. CC Attribution 3.0 License.



#### Community-based early warning systems for flood risk mitigation in Nepal

#### Paul J. Smith<sup>1</sup>, Sarah Brown<sup>2</sup>, and Sumit Dugar<sup>3</sup>

<sup>1</sup>Lancaster Environment Centre, Lancaster University, Lancaster, UK <sup>2</sup>Practical Action Consulting, Rugby, UK <sup>3</sup>Practical Action Consulting, Kathmandu, Nepal

Correspondence to: Paul J. Smith (paul@waternumbers.co.uk)

Received: 1 April 2016 – Discussion started: 15 April 2016 Revised: 16 October 2016 – Accepted: 27 October 2016 – Published: 20 March 2017



#### **Thank You**

sumit.dugar@practicalaction.org.np